

Staples Mill Road Small Area Plan Opportunities and Issues Public Meeting

January 13, 2022



Today's Agenda

- Study purpose and need
- Existing conditions
- Future no-build conditions
- Study vision, goals and objectives
- Questions and discussion





Today's Speakers





Nicole Mueller

Planning Specialist



Rob Vilak

District Traffic Engineer





Meredyth Sanders

Project Manager



Chris Tiesler, PE, PTOE

Principal Engineer



Caitlin Mildner, AICP

Planner

Agency Stakeholders

- Henrico County
- City of Richmond
- Richmond Regional Transportation Planning Organization (RRTPO)
- Greater Richmond Transit Company (GRTC)
- Virginia Department of Rail and Public Transportation (DRPT)
- Federal Highway Administration







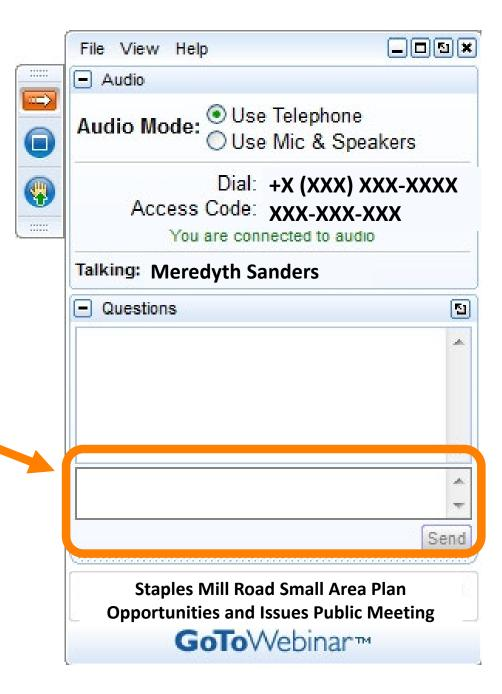






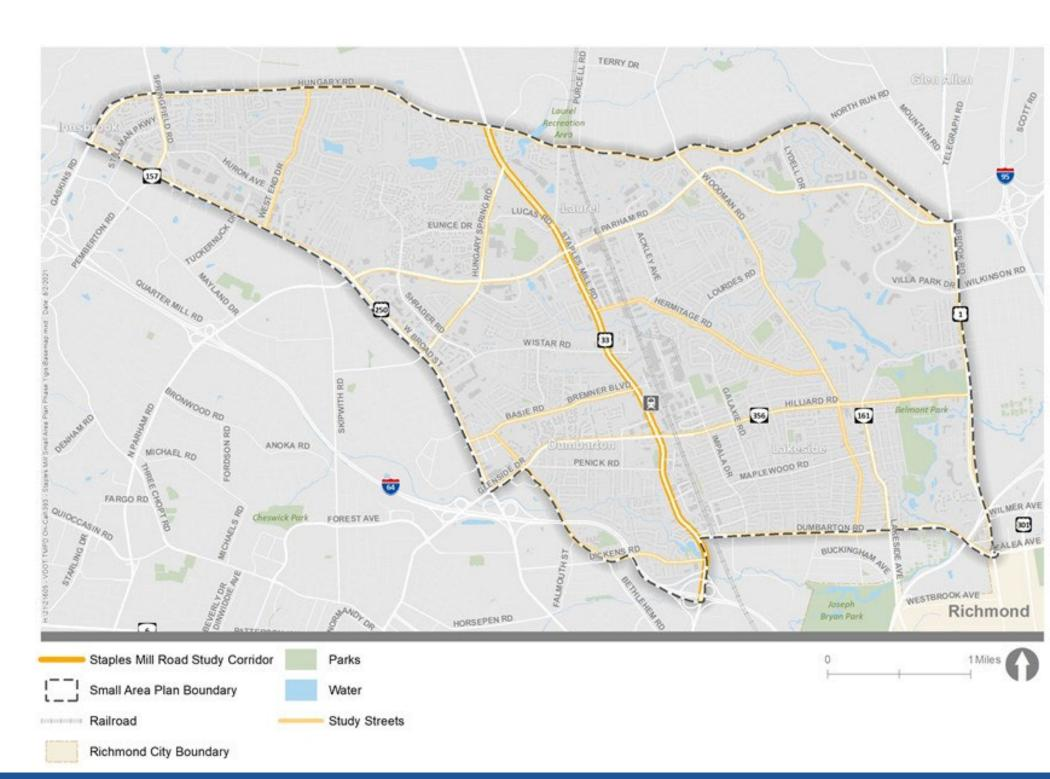
Navigating GoToWebinar

Send questions about the presentation and project through "Questions" Box



Study Area

- 3.7 miles of Staples Mill Road
- 12 square miles of Henrico County
- Connects Henrico County and the city of Richmond
- Regional crossroads via interchanges with Interstate 64 and Interstate 295



Study Need

• Transit-oriented development: a mix of residential, commercial, office, and entertainment centered around and near a transit station. Successful TOD depends on safe, convenient access by all modes (walking, biking, taking the bus, driving).



Study Purpose









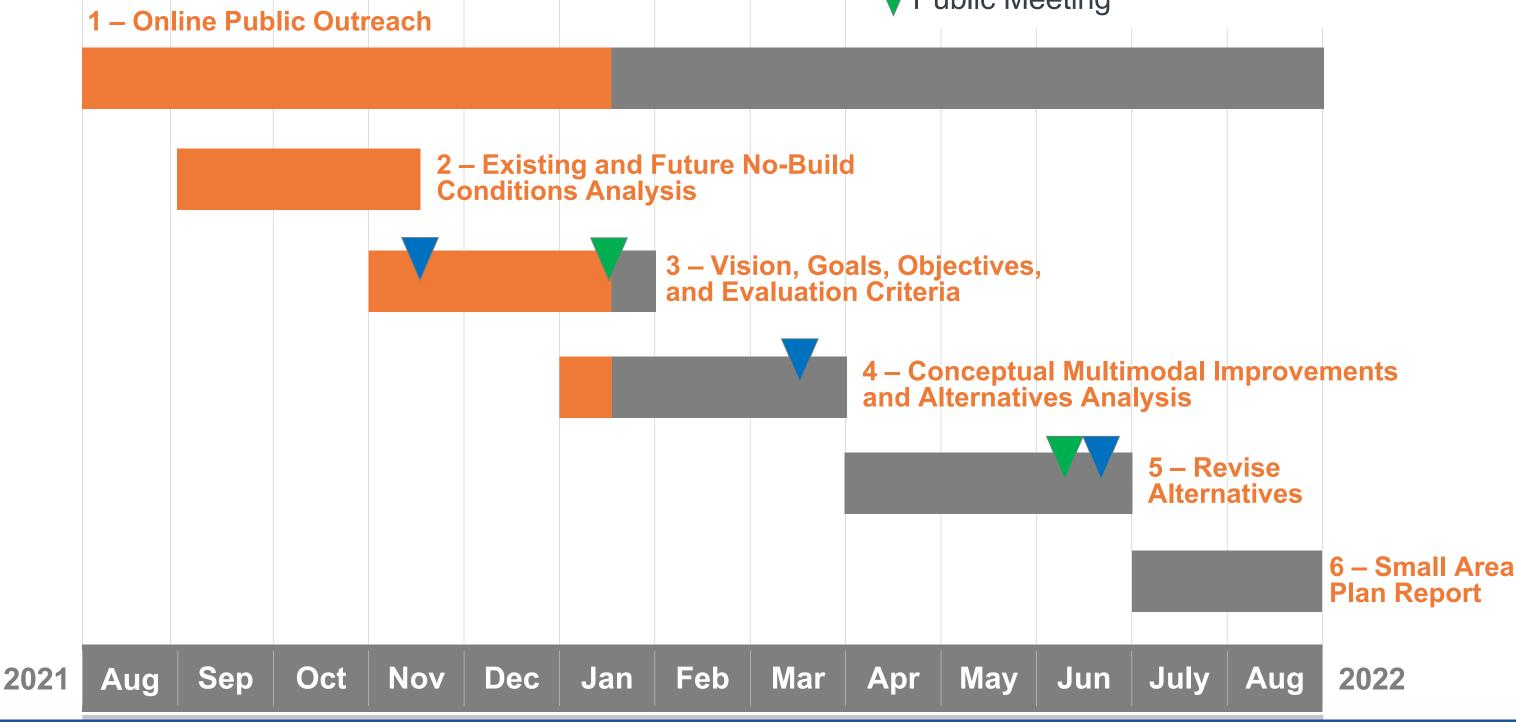


- Evaluate existing automobile, transit, bicycle, and pedestrian conditions
- Assess future travel projections and development patterns
- Generate alternatives
- Evaluate alternatives against goals and through community input
- Recommend a system of investments

Study Schedule


▼ Stakeholder Group Meeting

▼ Public Meeting



Walking in the Study Area

- Compared to the Greater
 Richmond Region, fewer people
 walk to work in Henrico County
- Sidewalks located along high speed (45+ mph) traffic
- Accessibility challenges (e.g., substandard sidewalks, curb ramps)
- Just 2 of 34 study intersections have marked crosswalks



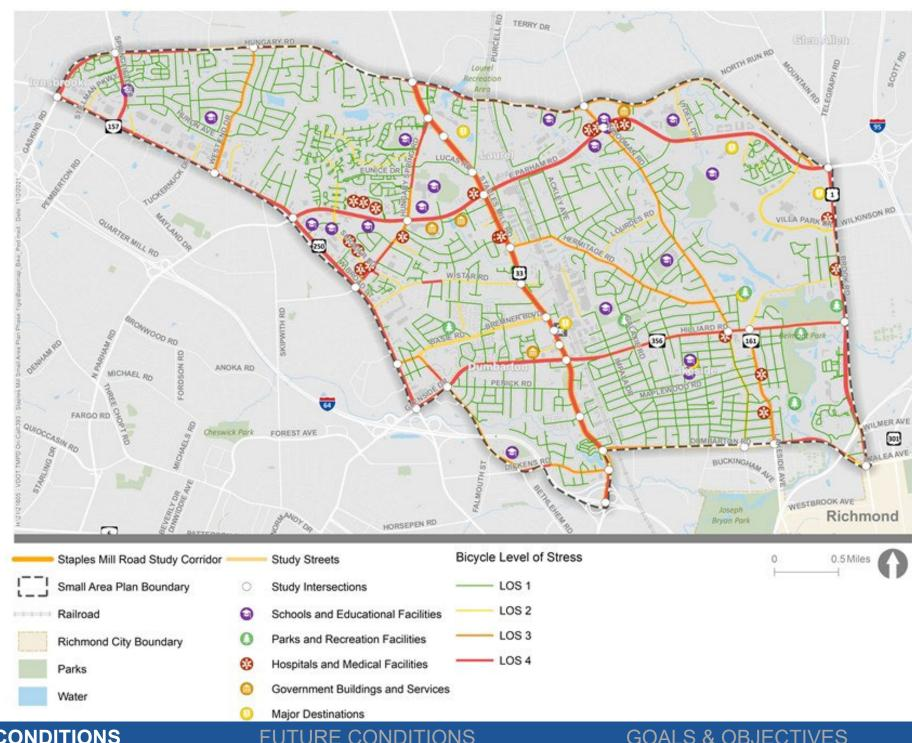






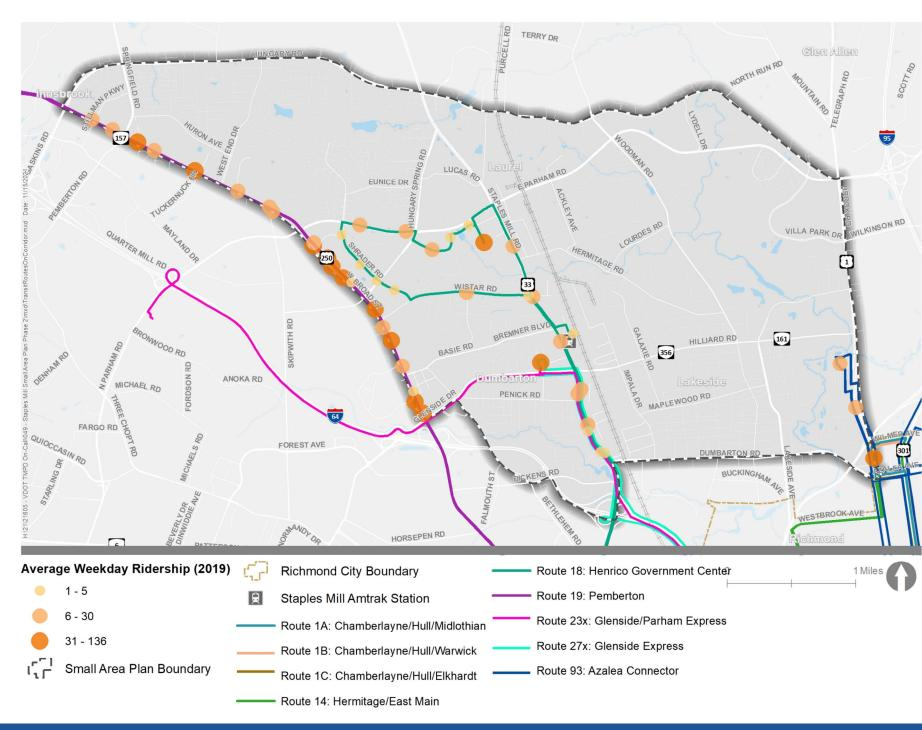
Biking in the Study Area

- Compared to the Greater Richmond Region, fewer people bike to work in Henrico County
- Few dedicated bicycle facilities
- Wide, high-speed, highvolume roads separate lowstress neighborhoods
- Community destinations (e.g., schools, shopping, parks) tend to be located on high-stress streets



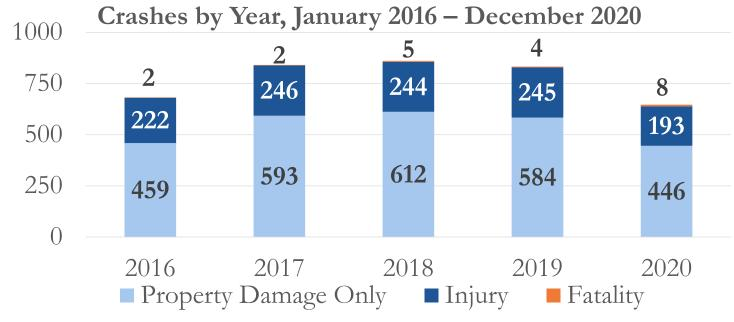
Taking Transit in the Study Area

- 2019 Greater Richmond Transit Company (GRTC) route and ridership data
- 9 study area routes
- Long transit commutes
 (37 minutes on average)
- Top destinations near Staples Mill include:
 - Western Government Center
 - Glenside Park & Ride

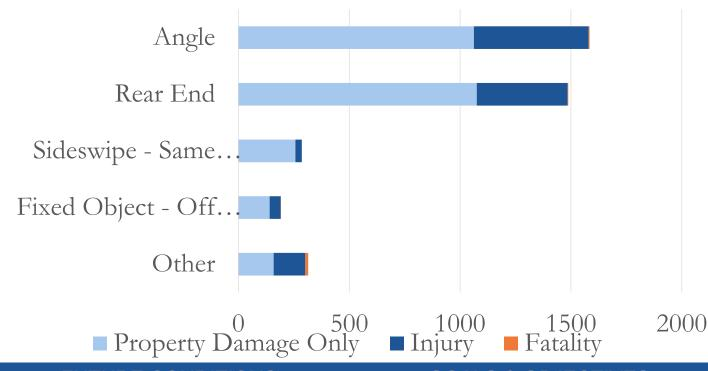


Safety in the Study Area

- Common crash types include angle crashes (41%) and rear end crashes (38%)
- Compared to total reported crashes, three crash types had higher proportions of injuries and fatalities:
 - Angle (33% injury or fatality)
 - Head on (59% injury or fatality)
 - Pedestrian (100% injury or fatality)



Reported Crashes by Crash Type and Severity



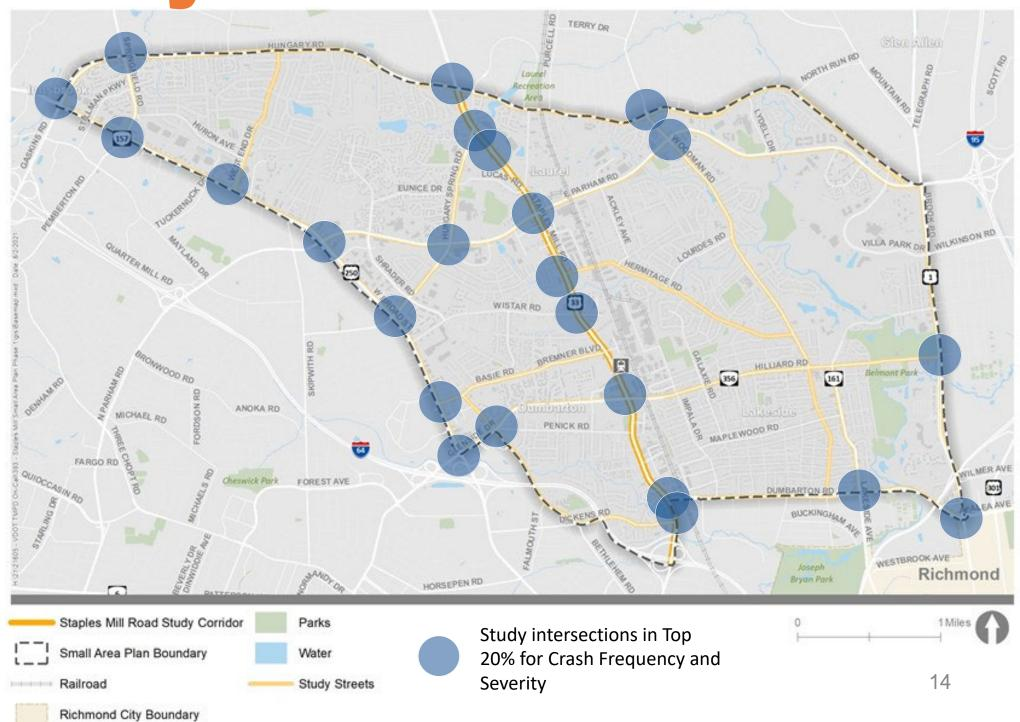
INTRODUCTION EXISTING CONDITIONS

FUTURE CONDITIONS

GOALS & OBJECTIVES

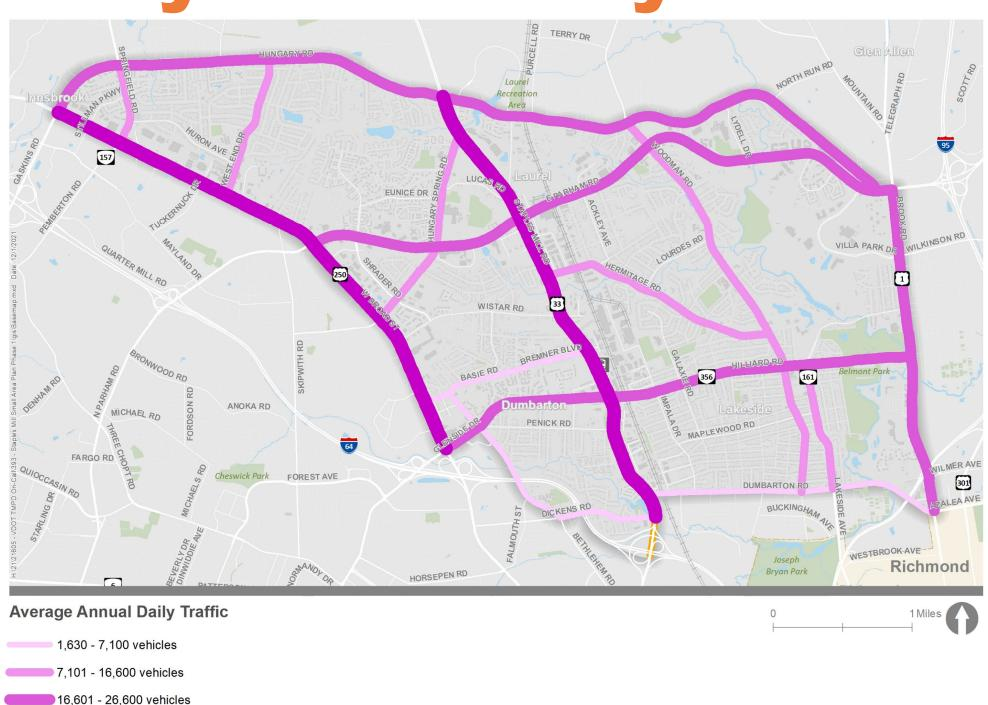
Safety in the Study Area

- Most crashes (88%) occurred at intersections
- Study intersections with high frequency and severity crashes include:
 - West Broad Street
 - Staples Mill Road
 - E Parham Road
 - Glenside Drive/Hilliard Road
 - Hungary Road
 - Dumbarton Road
 - Brook Road (Route 1)



Driving in the Study Area Today

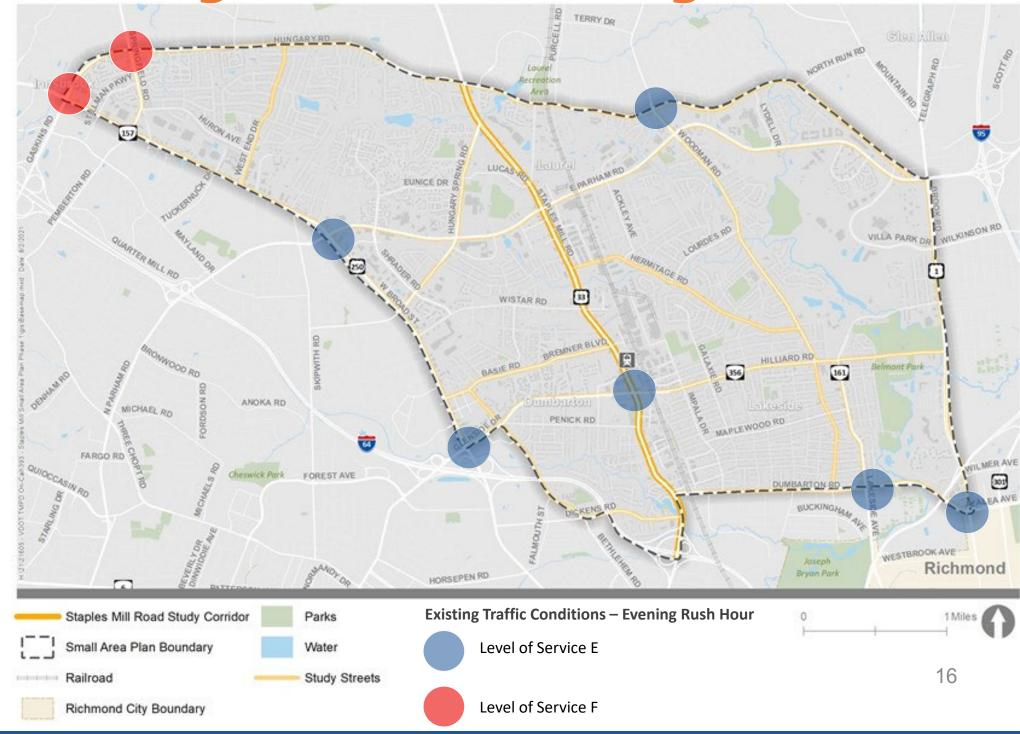
 High-volume roadways connect drivers to local and regional destinations



26,601 - 37,000 vehicles

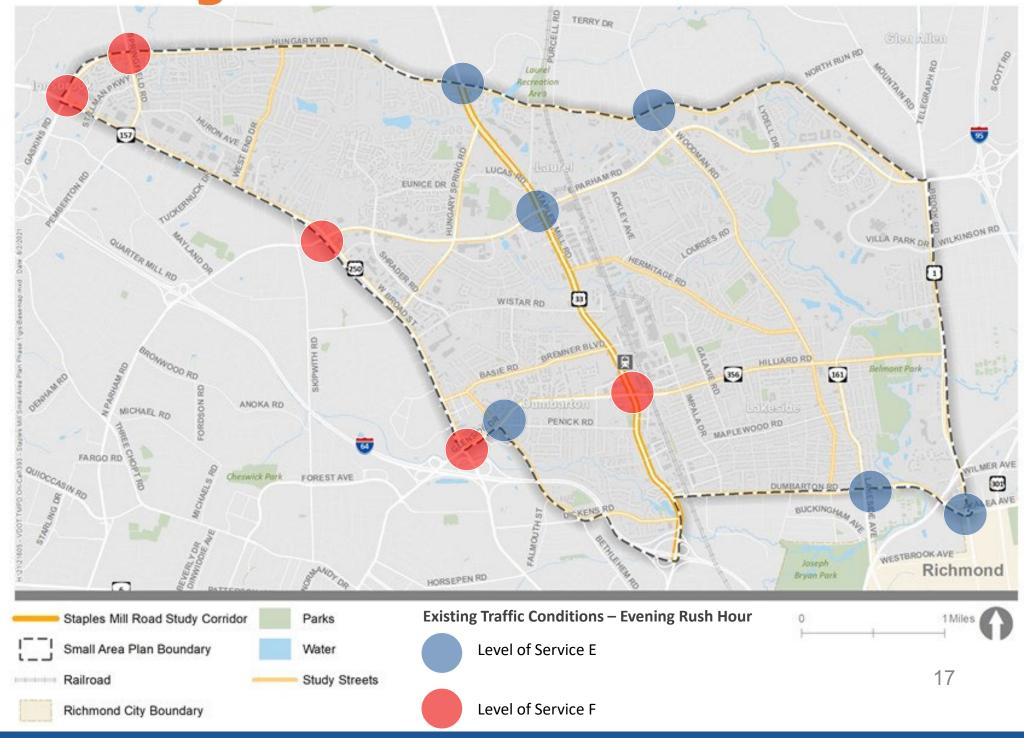
Driving in the Study Area Today

- High-volume roadways connect drivers to local and regional destinations
- Some intersections
 experience moderate to
 high delay during weekday
 rush hours
- Primarily located on: West Broad Street, Staples Mill Road, Gaskins/Hungary Road, and Dumbarton Road



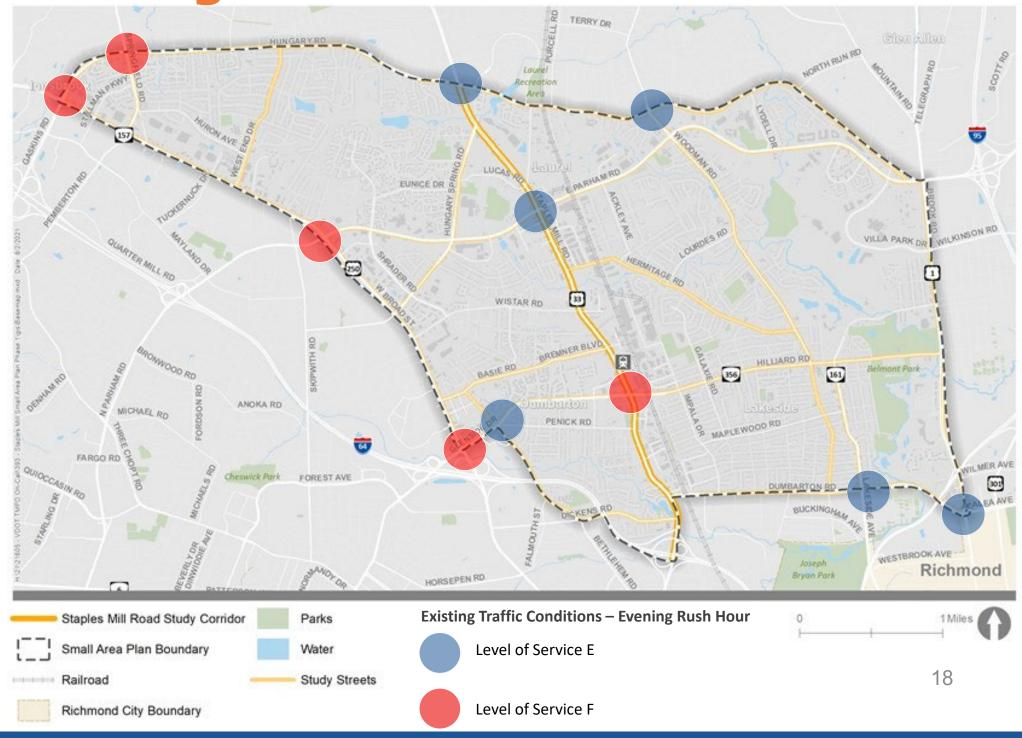
Driving in the Study Area in 2040

• Future no-build conditions consider leaving the roadways in their present state with routine maintenance, estimating future travel demand, and calculating future level of service (delays and travel times)



Driving in the Study Area in 2040

- New intersections
 experience moderate to
 high delay during weekday
 rush hours
- Primarily located on: West Broad Street, Staples Mill Road, Gaskins/Hungary Road, Dumbarton Road, Parham Road, and Glenside Drive/Hilliard Road



Study Vision

Staples Mill Road is a *Complete*Street that supports development and provides safe and comfortable travel for all uses and users of the roadway



GOALS & OBJECTIVES

19

Study Goals and Objectives

Goals	Objectives
Improve Safety and Comfort	Reduce/manage user conflict points
	Manage and encourage reduction in vehicular travel speeds
	Provide continuous, separated bicycle and pedestrian facilities
	Provide protected pedestrian crossing opportunities
Manage Congestion	Increase person throughput capacity
	Reduce travel time variability
	Make efficient use of right-of-way for all users

Study Goals and Objectives

Goals	Objectives
Support Economic Development	Provide access to jobs for users with a range of abilities
	Provide mode choice in access to employment opportunities
	Support implementation of the TOD Concept Plan for Staples Mill Road Station
	Accommodate a higher intensity of development
Foster Community and Environmental Health	Encourage mode shift by providing bicycle and pedestrian facilities that connect to existing and future generators
	Encourage mode shift by providing ADA accessible transit stops
	Prioritize multimodal investments to and near mixed and low-income housing developments

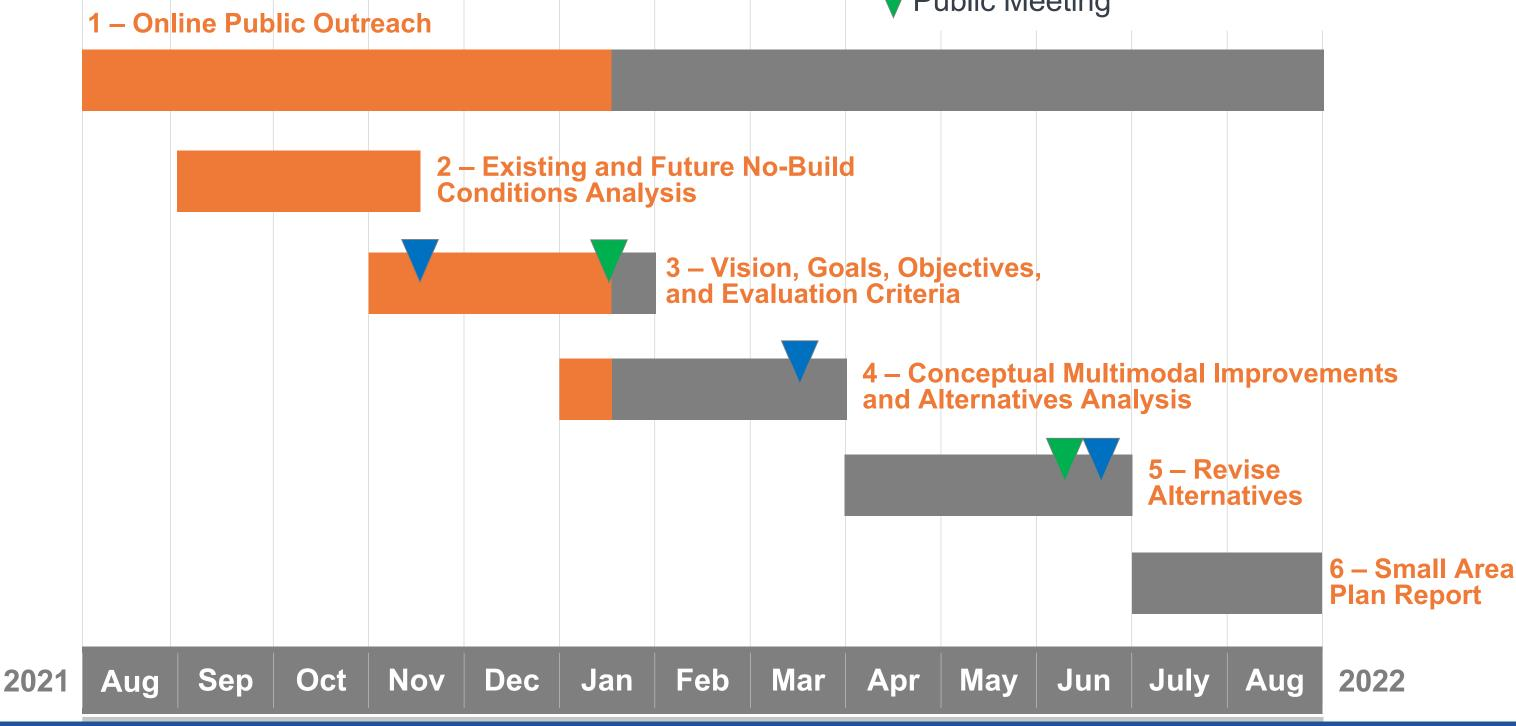
Study Goals and Objectives

Reflect Community Character Solicit community feedback on transportation alternatives

Next Steps

▼ Stakeholder Group Meeting

▼ Public Meeting



INTRODUCTION EXISTING CONDITIONS

FUTURE CONDITIONS

GOALS & OBJECTIVES

Next Steps

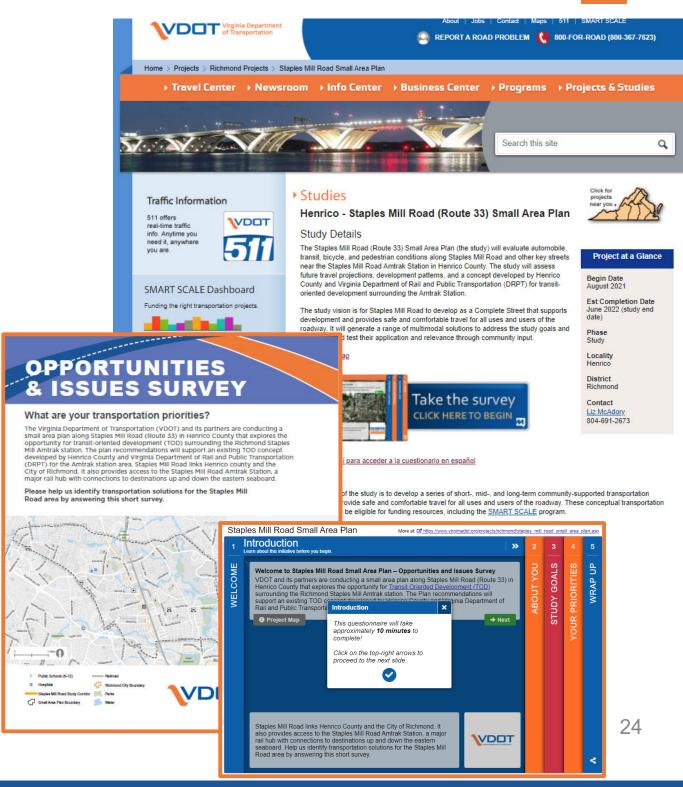
- Visit and share our website:
 https://www.virginiadot.org/projects/richmond/staples_mill_road_small_area_plan.asp
- Fill out our survey (closes January 22, 2022)







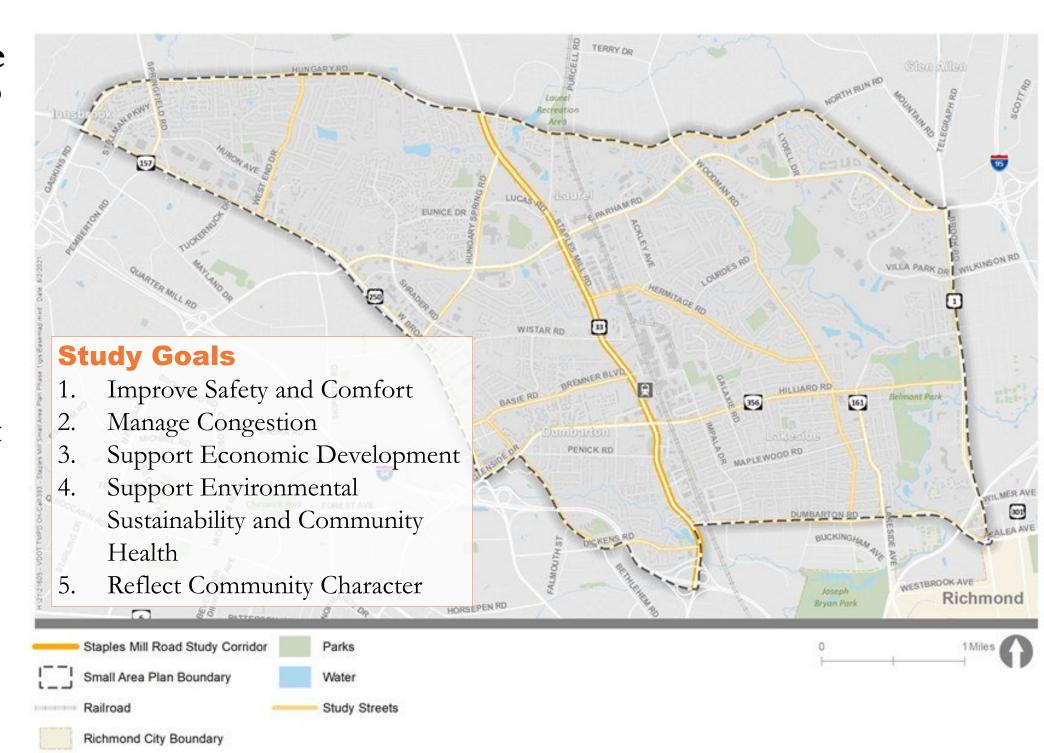
- Check out upcoming public meeting (Summer 2022)
- Download and read study documents



Discussion

What is your experience in the Staples Mill Road Study Area?

- What are the most challenging locations when you're getting around the study area and why?
- What makes you most uncomfortable when walking, biking, or driving in the study area? For instance, walking next to vehicles, visibility at crosswalks, turning vehicles etc.
- What study goals are the most important to you?



Thank you!

For more information

Contact

Nicole Mueller

Planning Specialist VDOT Richmond District Nicole.Mueller@VDOT.Virginia.gov 804-774-1624